#### **Basic Information**

Title:	Water Quality and the Landscape: Long-term monitoring of rapidly developing suburban watersheds
Project Number:	2003NH21B
Start Date:	3/1/2014
End Date:	2/28/2015
<b>Funding Source:</b>	
Congressional District:	NH01
Research Category:	Water Quality
Focus Category:	Non Point Pollution, Surface Water, Nutrients
Descriptors:	
Principal Investigators:	Michelle Daley

- 1. Buyofsky, L.A. 2006. Relationships between groundwater quality and landscape characteristics in the Lamprey River watershed. M.S. Dissertation, Department of Natural Resources, College of Life Science and Agriculture, University of New Hampshire, Durham, NH
- 2. Proto, Paul J. 2005, The Significance of High Flow Events in the Lamprey River Basin, New Hampshire, for Annual Elemental Export and Understanding Hydrologic Pathways. M.S. Dissertation, Department of Earth Sciences, College of Engineering and Physical Sciences, University of New Hampshire, Durham, NH, 176 pages.
- 3. Buyofsky, Lauren A. May 2006. Relationships between groundwater quality and landscape characteristics in the Lamprey River watershed, MS Dissertation, Department of Natural Resources, College of Life Sciences and Agriculture, University of New Hampshire, Durham, NH, .
- 4. Legere, K.A. September 2007. Nitrogen loading in coastal watersheds of New Hampshire: an application of the SPARROW model. Masters Thesis, University of New Hampshire, Durham, NH. 75 pages.
- 5. Traer, K. December 2007. Controls on denitrification in a northeastern coastal suburban riparian zone. Masters Thesis, University of New Hampshire, Durham, NH. 97 pages.
- 6. Buyofsky, Lauren A., 2006, Relationships between groundwater quality and landscape characteristics in the Lamprey River watershed, "MS Dissertation", Department of Natural Resources, College of Life Science and Agriculture, University of New Hampshire, Durham, NH, 176 pages.
- 7. Daley, M.L., J.D. Potter, W.H. McDowell. 2009. Salinization of urbanizing New Hampshire streams and groundwater: Impacts of road salt and hydrologic variability. Journal of the North American Benthological Society, submitted.
- 8. Buyofsky, Lauren A., 2006, Relationships between groundwater quality and landscape characteristics in the Lamprey River watershed, "MS Dissertation", Department of Natural Resources, College of Life Science and Agriculture, University of New Hampshire, Durham, NH, 176 pages.
- 9. Daley, M.L., J.D. Potter and W.H. McDowell. 2009. Salinization of urbanizing New Hampshire streams and groundwater: impacts of road salt and hydrologic variability. Journal of the North American Benthological Society 28(4):929-940.

- 10. DiFranco, E. 2009. Spatial and temporal trends of dissolved nitrous oxide in the Lamprey River watershed and controls on the end-products of denitrification. M.S. Dissertation, Department of Natural Resources & the Environment, College of Life Science and Agriculture, University of New Hampshire, Durham, NH, 108 pages.
- 11. Daley, M.L. and W.H. McDowell. In Preparation. Nitrogen saturation in highly retentive coastal urbanizing watersheds. Ecosystems.
- 12. Daley, M.L. 2009. Nitrogen Sources and Retention within the Lamprey River Watershed and Implications for Management. State of the Estuaries Conference. Somersworth, NH. October 2009.
- 13. Daley, M.L. 2009. Water Quality of Private Wells in Suburban NH and Impacts of Land Use. Northeast Private Well Symposium. Portland, ME. November, 2009.
- 14. Daley, M.L. 2009. Spatial and Temporal variability in nitrogen concentrations, export and retention in the Lamprey River watershed. Joint NH Water and Watershed Conference. Concord, NH. November, 2009.
- 15. Daley, M.L. and W.H. McDowell. 2009. Nitrogen Saturation in Highly Retentive Watersheds? American Geophysical Union Fall Conference, San Francisco, CA. December, 2009.
- 16. Buyofsky, Lauren A., 2006, Relationships between groundwater quality and landscape characteristics in the Lamprey River watershed, "MS Dissertation", Department of Natural Resources, College of Life Science and Agriculture, University of New Hampshire, Durham, NH, 176 pages.
- 17. Daley, M.L., J.D. Potter and W.H. McDowell, 2010, Nitrogen Assessment for the Lamprey River Watershed, Report prepared for the New Hampshire Department of Environmental Services. http://des.nh.gov/organization/divisions/water/wmb/coastal/documents/unh\_nitrogenassessment.pdf
- 18. Dunlap, K, 2010, Seasonal Nitrate Dynamics in an Agriculturally Influenced NH Headwater Stream, M.S. Dissertation, Department of Natural Resources & the Environment, College of Life Science and Agriculture, University of New Hampshire, Durham, NH, 102 pages.
- 19. Galvin, M, 2010, Hydrologic and nutrient dynamics in an agriculturally influenced New England floodplain, M.S. Dissertation, Department of Natural Resources & the Environment, College of Life Science and Agriculture, University of New Hampshire, Durham, NH, 94 pages.
- 20. Daley, M.L., W.H. McDowell, B. Sive, and R. Talbot, In Preparation, Factors controlling atmospheric deposition at a coastal suburban site, Journal of Geophysical Research (Atmospheres).
- 21. Daley, M.L. and W.H. McDowell, 2010, Landscape controls on dissolved nutrients, organic matter and major ions in a suburbanizing watershed, American Geophysical Union Fall Conference, San Francisco, CA, December, 2010.
- 22. Davis, J.M., W.H. McDowell, J.E. Campbell and A.N. Hristov, 2010, Hydrological and biogeochemical investigation of an agricultural watershed, southeast New Hampshire, USA, American Geophysical Union Fall Conference, San Francisco, CA, December, 2010.
- 23. Hope, A.J. 2010. Ecosystem Processes in a Piped Stream. Plum Island Ecosystems Long Term Ecological Research All Scientists Meeting, Woods Hole, MA. April 8, 2010.
- 24. Hope, A.J. and W.H. McDowell, 2010, Ecosystem Processes in a Piped Stream, Aquatic Sciences: Global Changes from Center to Edge, ASLO & NABS Joint Summer Meeting, Santa Fe, NM, June 2010.
- 25. Buyofsky, Lauren A., 2006, Relationships between groundwater quality and landscape characteristics in the Lamprey River watershed, "MS Dissertation", Department of Natural Resources, College of Life Science and Agriculture, University of New Hampshire, Durham, NH, 176 pages.
- 26. McDowell, W.H., M.L. Daley and J.D. Potter, 2011, Dissolved organic matter dynamics in a suburban basin: wetlands and people drive quantity and quality, North American Benthological Society Meeting, Providence, RI, May 2011.
- 27. McDowell, W.H. and M.L. Daley, 2011, Net Manageable Nitrogen: Definition and Rationale for a new approach to nitrogen management in moderately impacted watersheds, American Geophysical Union Fall Conference, San Francisco, CA, December, 2011.
- 28. McDowell, W.H. and M.L. Daley, 2011, Net Manageable Nitrogen: Definition and Rationale for a new approach to nitrogen management in moderately impacted watersheds, National Academy Keck

- Futures Initiative Ecosystem Services Conference, Irvine, CA, November, 2011.
- 29. Daley, M.L. and W.H. McDowell, In Preparation, Nitrogen saturation in highly retentive coastal urbanizing watersheds, Ecological Applications.
- 30. Baillio, J., 2012, Controls on variability of dissolved greenhouse gas concentration and emissions from small streams in southeastern New Hampshire, MS Dissertation, Department of Natural Resources & the Environment, College of Life Science and Agriculture, University of New Hampshire, Durham, NH, 111 pages.
- 31. Daley, M.L. and W.H. McDowell, In Preparation, Human impacts on stream nitrogen chemistry and watershed N retention across a wide range of rural to urban catchments, Ecological Applications.
- 32. Liptzin, D., M.L. Daley, and W.H. McDowell. Accepted. A comparison of wet deposition collectors at a coastal rural site. Submitted to Water, Air, & Soil Pollution. April 2013.
- 33. Parham, L., 2012, Spatial and temporal variation in degradation of dissolved organic carbon on the main stem of the Lamprey River, MS Dissertation, Department of Natural Resources & the Environment, College of Life Science and Agriculture, University of New Hampshire, Durham, NH, 66 pages.
- 34. Hope, A.J., W.H. McDowell, W.M. Wollheim, Submitted, Ecosystem metabolism and nutrient uptake in an urban, piped headwater stream, Biogeochemistry.
- 35. Buyofsky, Lauren A., 2006, Relationships between groundwater quality and landscape characteristics in the Lamprey River watershed, "MS Dissertation", Department of Natural Resources, College of Life Science and Agriculture, University of New Hampshire, Durham, NH, 176 pages.
- 36. Hope, A.J., W.H. McDowell, W.M. Wollheim. 2013. Ecosystem metabolism and nutrient uptake in an urban, piped headwater stream. Biogeochemistry. September 2013. DOI 10.1007/s10533-013-9900-y
- 37. Liptzin, D., M.L. Daley, and W.H. McDowell. 2013. A comparison of wet deposition collectors at a coastal rural site. Water, Air, & Soil Pollution. 224(5):1558. 2013.
- 38. Buyofsky, Lauren A., 2006, Relationships between groundwater quality and landscape characteristics in the Lamprey River watershed, "MS Dissertation", Department of Natural Resources, College of Life Science and Agriculture, University of New Hampshire, Durham, NH, 176 pages.
- 39. Heffernan, J.B., P.A. Soranno, M.J. Angilletta, L.B. Buckley, D.S. Gruner, T.H. Keitt, J.R. Kellner, J.S. Kominoski, A.V. Rocha, J. Xiao, T.K. Harms, S.J. Goring, L.E. Koenig, W.H. McDowell, H. Powell, A.D. Richardson, C.A. Stow, R. Vargas, K.C. Weathers. 2014. Macrosystems ecology: understanding ecological patterns and processes at continental scales. Frontiers in Ecology and the Environment 12: 5-14.
- 40. Flint, S.F. and W.H. McDowell. 2015. Effects of headwater wetlands on dissolved nitrogen and dissolved organic carbon concentrations in a suburban New Hampshire watershed. Freshwater Science 34:456-471.
- 41. Kaushal, S.S., W.H. McDowell, and W.M. Wollheim. 2014. Tracking evolution of urban biogeochemical cycles: past, present, and future. Biogeochemistry 121:1-21.
- 42. Koenig, L.E., A.J. Baumann, and W.H. McDowell. 2014. Improving automated phosphorus measurements in freshwater: an analytical approach to eliminating silica interference. Limnology and Oceanography: Methods. Limnology and Oceanography: Methods. 12:223–231. DOI: 10.4319/lom.2014.12.223. March 2014.
- 43. McDowell, W.H. 2014. NEON and STREON: opportunities and challenges for the aquatic sciences. Freshwater Science. 34:386-391.
- 44. Meyer, A. 2014. Response of ammonium uptake to carbon availability in an agriculturally influenced first order stream. M.S. Dissertation, Department of Natural Resources & the Environment, College of Life Science and Agriculture, University of New Hampshire, Durham, NH, 50 pages.
- 45. Shonka, N. 2014. Water quality sensors provide insight into the suspended solids dynamics of high flow storm events in the Lamprey River. M.S. Dissertation, Department of Natural Resources & the Environment, College of Life Science and Agriculture, University of New Hampshire, Durham, NH, 93 pages.

- 46. Sullivan, M. 2014. Groundwater nitrogen attenuation in suburban and urban riparian zones. M.S. Dissertation, Department of Natural Resources & the Environment, College of Life Science and Agriculture, University of New Hampshire, Durham, NH, 94 pages.
- 47. Appling, A. Leon, M. and McDowell, W.H. 2014. Reducing bias and quantifying uncertainty in watershed flux estimates: The R package loadflex. Submitted December 2014 to Ecosphere.

#### Statement of Critical Regional or State Water Problem

New Hampshire's surface waters are a very valuable resource, contributing to the state's economic base through recreation (fishing, boating, and swimming), tourism and real estate values, and drinking water supplies. New Hampshire is experiencing rapid growth in several counties and from 1990 to 2004 the state grew twice as fast as the rest of New England, with a state-wide average population increase of 17.2% during that period (Society for Protection of NH Forests 2005). New Hampshire watersheds rank among the most highly threatened watersheds in the nation because of the high potential for conversion of private forests to residential development. In fact, three of the four most threatened watersheds in the US which could experience the largest change in water quality as a result of increased residential development in private forests occur at least partially in New Hampshire (Stein et al. 2009).

The long-term impacts of this rapid population growth and the associated changes in land use on New Hampshire's surface waters are uncertain. Of particular concern are the impacts of non-point sources of pollution such as septic systems, urban runoff, stormwater, application of road salt and fertilizers, deforestation, and wetland conversion. Long-term datasets that include seasonal and year-to-year variability in precipitation, weather patterns and other factors are needed to adequately document the cumulative effects of land use change and quantify the effectiveness of watershed management programs. No other agency or research program (e.g. NH Department of Environmental Services (NH DES), US Geological Survey (USGS) or Environmental Protection Agency (EPA)) has implemented such a long-term program.

#### **Statement of Results or Benefits**

The proposed project will provide detailed, high-quality, long-term datasets which will allow for a better understanding of the impacts of land use change and development on surface water quality. These surface water datasets could support the development, testing and refinement of predictive models, accurately assess the impacts of watershed management practices on drinking water supplies, assess efforts to reduce surface water quality impairments, and be potential early warning signs of dramatic changes to surface water quality in the region resulting from rapid development. Long-term datasets from this project will be essential to adaptive management strategies that strive to reduce non-point sources of nitrogen pollution in New Hampshire's Great Bay watershed which is currently impaired by elevated nitrogen and in violation of the Federal Clean Water Act. A list of selected recent presentations, publications and press releases that utilize long-term datasets supported by NH WRRC funding for this project is included at the end of this proposal.

#### **Objectives of the Project**

This project allows for the continued collection of long-term water quality data in New Hampshire. It will use University of New Hampshire (UNH) staff, students and volunteers from local communities to collect samples from the Lamprey and Oyster River watersheds located in southeast NH and the Ossipee River watershed in central NH. All three watersheds are located in counties experiencing high population growth rates (Figure 1). Both the Lamprey and Ossipee watersheds are predicted to more than double in population from 1998 to 2020 (Sundquist and Stevens 1999). Surface water sites within each of the 3 watersheds and details on long-term datasets collected are described below. Together these 3 watersheds capture a broad range of urban, rural and agricultural land uses as well as a range of forests and wetland cover types.

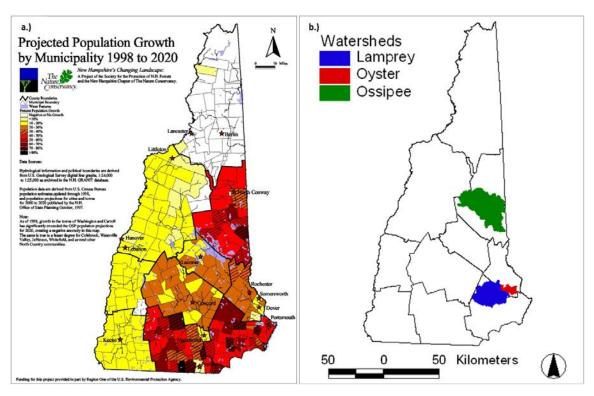


Figure 1. Projected population growth in New Hampshire (Figure from Sundquist and Stevens 1999; A) and study watersheds experiencing high population growth (B).

#### Methods, Procedures and Facilities

#### Lamprey River Hydrologic Observatory

The Lamprey River watershed (479 km²) is a rural watershed located in southeastern NH and is under large development pressure as the greater area experiences the highest population growth in the state. The Lamprey River Hydrologic Observatory (LRHO) is a name given to the entire Lamprey River basin as it serves as a platform to study the hydrology and biogeochemistry of a suburban basin and is used by the UNH community as a focal point for student and faculty research, teaching and outreach. Our goal for the long-term Lamprey water quality monitoring program is to document

changes in water quality as the Lamprey watershed becomes increasingly more developed and to understand the controls on N transformations and losses.

The Lamprey River has been sampled weekly and during major runoff events since September 1999 at site LMP73 which is co-located with the Lamprey River USGS gauging station (01073500) in Durham, NH. Two additional sites were added to the long-term Lamprey River monitoring program in January 2004. One site (NOR27) was located on the North River, the Lamprey River's largest tributary, less than 1 km downstream from the USGS gauging station (01073460) in Epping, NH. The other site (Wednesday Hill Brook; site WHB01) drains a small suburban area in Lee, NH where residents rely solely on private wells and private septic systems for water supply and waste disposal. A stream gauge at WHB01 is operated by UNH staff and/or students. Sites NOR27 and WHB01 were sampled on a weekly basis through 2010 and in January 2011, the North River sampling frequency (site NOR27) was reduced to monthly because accurate measures of river discharge were no longer possible. Site WHB01 along with LMP73 remain at a weekly and major storm event sampling frequency. Several other sites have been sampled for multiple years on a less frequent basis to assess the spatial variability of water quality in sub-basins with various land uses and development intensities. In the past year, 14 additional sites were sampled on a monthly basis. All LRHO stream water samples are collected by UNH staff and/or students.

#### Oyster River watershed

The Oyster River watershed (80 km²) is a small watershed in southeast NH where land use ranges from rural to urban. Two urban sub-basins, College Brook (CB) and Pettee Brook (PB), were selected for long-term sampling in January 2004. Both sub-basins are dominated by the University of New Hampshire (UNH) and receive a variety of non-point pollution from several different land uses. Three sites (CB00.5, CB01.5 and CB03.0) are sampled along College brook which drains the center of campus and one site (PB02.0) is located on Pettee Brook which drains the northern section of campus. Both sub-basins drain areas with high amounts of impervious surface and College Brook also drains the UNH dairy farm and athletic fields. Historic water quality data for these two sites are available from 1991. UNH staff and/or students currently sample these sites on a monthly basis.

#### Ossipee River watershed

The entire Ossipee River watershed (952 km²) is classified as rural due to its low but increasing population. Seven sites in the watershed were selected for long-term monitoring in May of 2004. These sites are monitored monthly by volunteers and staff of the Green Mountain Conservation Group (GMCG) and were chosen to capture the areas of concentrated growth and monitor the major inputs and outputs from Ossipee Lake. Additional sites are selected by GMCG for volunteer monitoring during non-winter months (May to November). WRRC staff assist GMCG in site selection and data interpretation. In 2006, the GMCG worked with the Department of Environmental Services to establish a Volunteer Biological Assessment Program (VBAP) for the Ossipee Watershed. Numerous volunteers, including students from five local schools, assist with invertebrate sampling at a total of eleven sites.

#### Water Quality Analysis

Field parameters (pH, conductivity, dissolved oxygen (DO) and temperature) are measured at all sites. Water samples are filtered in the field using pre-combusted glass fiber filters (0.7 µm pore size), and frozen until analysis of dissolved constituents. Samples collected at all LRHO, CB, PB and the 7 long-term GMCG sites are analyzed for dissolved organic carbon (DOC), total dissolved nitrogen (TDN), nitrate (NO<sub>3</sub>-N), ammonium (NH<sub>4</sub>-N), dissolved organic nitrogen (DON), orthophosphate (PO<sub>4</sub>-P), chloride (Cl<sup>-</sup>), sulfate (SO<sub>4</sub>-S), sodium (Na<sup>+</sup>), potassium (K<sup>+</sup>), magnesium (Mg<sup>+2</sup>), calcium (Ca<sup>+2</sup>), and silica (SiO<sub>2</sub>). Water chemistry is also analyzed on a sub-set of the GMCG seasonal sites and turbidity is also measured in the field at all GMCG sites. Samples collected since October 2002 from LMP73 are also analyzed for total suspended sediment (TSS), particulate carbon (PC), particulate nitrogen (PN) and dissolved inorganic carbon (DIC). All samples are analyzed in the Water Quality Analysis Laboratory (WQAL) of the NH WRRC on the campus of UNH, Durham, NH. Methods for analyses include ion chromatography (Cl<sup>-</sup>, NO<sub>3</sub><sup>-</sup>, SO<sub>4</sub><sup>-2</sup> and Na<sup>+</sup>, K<sup>+</sup>, Mg<sup>+2</sup>, Ca<sup>+2</sup>), discrete colorimetric analysis (NH<sub>4</sub>, PO<sub>4</sub>, NO<sub>3</sub>/NO<sub>2</sub>), and High Temperature Oxidation (DOC, TDN). All methods are widely accepted techniques for analysis of each analyte.

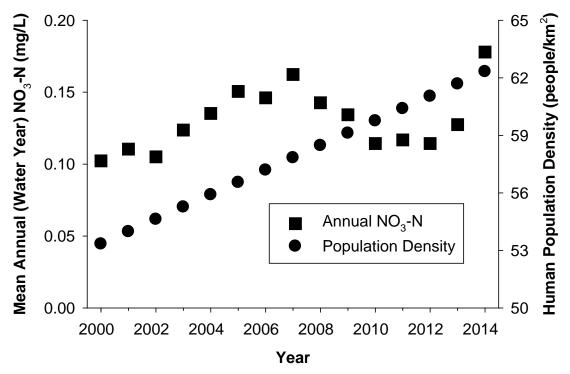
The WQAL was established by the Department of Natural Resources in 1996 to meet the needs of various research and teaching projects both on and off the UNH campus. It is currently administered by the NH Water Resources Research Center and housed in James Hall. Dr. William McDowell is the Laboratory Director and Mr. Jody Potter is the Laboratory Manager. Together, they have over 40 years of experience in water quality analysis, and have numerous publications in the fields of water quality, biogeochemistry, and aquatic ecology.

#### **Principal Findings and Significance**

#### Lamprey River Hydrologic Observatory

Analysis of samples collected in 2014 from the LRHO is 75% complete. Results of stream chemistry to date show a significant increase in weekly nitrate concentrations during the first 10 years (Water Years (WY) 2000-2009) of monitoring at LMP73 based on the Seasonal-Kendall Test (SKT; seasons set to 52) flow-adjusted nitrate concentrations (SKT t = 0.28, p < 0.01). However, there is no statistically significant change in nitrate concentrations over the entire study period (2009-2014; Figure 2). There was no significant change in nitrate concentrations at NOR27 or WHB01 over the last 10 years (2004-2013). We have shown previously that stream water nitrate is related to watershed population density (Daley 2002) and since suburbanization continues to occur throughout the greater Lamprey River watershed, population growth is likely responsible for the increase in stream water nitrate over the initial 10-year period. The watershed population density increased from 53 to 60 people/km<sup>2</sup> or by 12% from 2000 to 2010 (2000 and 2010 Census). Preliminary 2014 analysis suggests that nitrate levels are at or above the highest levels previously measured in 2007. We are uncertain if nitrate levels in LMP73 will remain relatively constant, increase or decrease with changing climate, land use and management in the watershed. Wednesday Hill Brook watershed is near its development capacity, unless the Town of Lee, NH changes its zoning regulations, and the lack of increase in WHB01 nitrate may be due to the limited

population growth in this watershed, that this watershed has reached nitrogen saturation or that the current time period of data collection is not reflective of long-term trends. Changes in Lamprey River nitrogen, especially nitrate, can have significant impacts for the downstream receiving water body, the Great Bay estuarine system which is impaired by elevated nitrogen and is currently in violation of the Federal Clean Water Act. Tidal tributaries to the bay are experiencing dangerously low dissolved oxygen levels and the bay is experiencing a significant loss of eelgrass which provides important habitat for aquatic life. The Lamprey River is the largest tributary to Great Bay, and thus the long-term data provided by the NH WRRC from the LRHO are of considerable interest for watershed management.



**Figure 2**. Annual (water year) mean nitrate concentration and estimated annual human population density from 2000-2014 (2000 and 2010 Census) in the Lamprey River basin. There is no statistically significant change in annual nitrate concentrations over the entire study period (2009-2014). Note that nitrate analysis for 2014 is 75% complete.

When we combine our specific conductance data (2003-2014) with data collected by the USGS (1978-1999), we see a long-term increase in specific conductance in the Lamprey River with a slight decline in recent years (Figure 3). Sodium and chloride concentrations are directly related to specific conductance  $(r^2=0.95,\,p<0.01$  for Na<sup>+</sup>;  $r^2=0.93,\,p<0.01$  for Cl<sup>-</sup>) and we conclude that this increase in specific conductance indicates a corresponding increase in Lamprey River NaCl. Since Na<sup>+</sup> and Cl<sup>-</sup> are strongly correlated with impervious surfaces in southeast NH (Daley et al. 2009) and road pavement among southeastern and central NH basins, we conclude that the associated road salt application to these surfaces is responsible for this long-term

increase in streamwater NaCl. The slight decline in recent years is likely due to the flushing effect of the 2006 and 2007 100-year flood events (Daley et al. 2009), but we are uncertain how long this slight decline will persist and thus continued monitoring is necessary to better understand how the interaction between human activities and climate variability affects water quality.

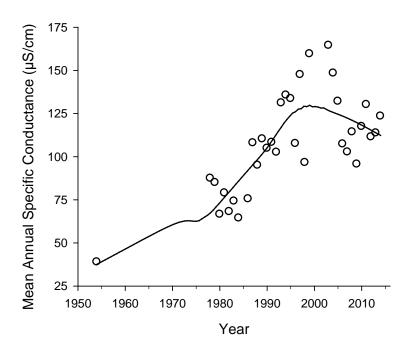


Figure 3. Mean annual specific conductance in the Lamprey River at LMP73 (co-located with the USGS gauging station in Durham, NH. (modified from Daley et al. 2009).

#### Oyster River watershed

Laboratory analysis of the monthly CB and PB samples collected in 2014 is 83% complete. Recent data show that DO is lowest at the CB upstream station (CB00.5) where it does drop below 5 mg/L (level that is necessary to support in-stream biota) during the summer months. The downstream stations do not drop below 5 mg/L and this difference is due to the hydrologic and biogeochemical properties of the upstream sampling location which has slow stream flow, high dissolved organic matter content and resembles a wetland. DO increases downstream as flow becomes faster and the stream is re-aerated. It is highly unlikely that historical incinerator operations are impacting present day DO levels in this brook as they have in the past.

Data from 2000 until now indicate that the steam is strongly impacted by road salt application at its origin, which is essentially a road-side ditch along the state highway leading to a wetland area, and by road salt applied by UNH and the town of Durham which drains to the middle and lower reaches of the brook. Average sodium and chloride concentrations, as well as specific conductance, appear to have remained reasonably constant since 2001, but are much higher than in 1991 (Daley et al. 2009). Concentrations are highest at the upstream stations and tend to decline downstream as the stream flows through the campus athletic fields and then increase as the stream passes through the heart of campus and downtown Durham. Concentrations are also highest during years of low flow. Data from this project have been used to list College Brook as impaired for excess chloride.

College Brook and Pettee Brook have noticeably higher nitrogen concentrations than many other local streams draining less developed or undeveloped watersheds. As College Brook flows from upstream to downstream where it becomes more aerated, ammonium decreases and nitrate increases (Figure 4) indicating that nitrification is occurring in the stream channel. However, an increase in total dissolved nitrogen (Figure 5) indicates that there are additional sources of nitrogen entering the stream as it flows downstream though UNH and Durham. This is possibly from fertilization of the athletic fields, storm water runoff or exfiltration from sewage lines. There is no statistically significant change in nitrate or TDN concentrations from 2000 to 2014 at the station with the longest record (CB01.5).

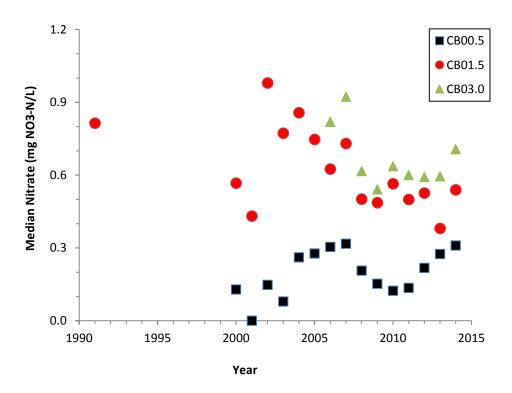


Figure 4. Median annual dissolved inorganic nitrogen (DIN) in College Brook from the headwaters (CB00.5) to the mouth (CB03.0).

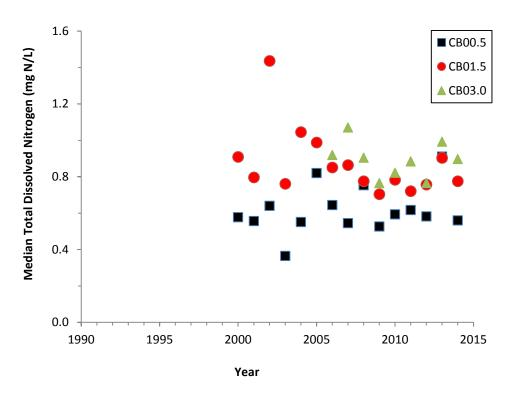


Figure 5. Median annual total dissolved nitrogen (TDN) in College Brook from the headwaters (CB00.5) to the mouth (CB03.0).

#### Ossipee Watershed

Collaboration with the Green Mountain Conservation Group (GMCG) and their sampling of the Ossipee River watershed provides much benefit to the NH WRRC and the long-term monitoring of rapidly developing suburban watersheds. Volunteers sampled streams within the watershed every 2 weeks from April through October, and monthly winter sampling was conducted by volunteers and GMCG staff at 7 sites. Over 100 samples were collected for analysis in the WQAL and additional field data was collected at over 40 sites throughout 6 towns using the help of many volunteers. Many presentations were made to planning boards, conservation commissions and other local government groups (see information transfer section below). Data have been used to heighten awareness of the impacts of excessive road salting and snow dumping in local streams. The impact of road salting in this central NH watershed is similar to what we see in coastal NH. Communication with local road agents has led to the remediation in one development where road salting was an issue. Samples collected and data generated from this funding have shown an improvement in water chemistry following reduced salting and snow dumping. Data have also been useful in promoting low impact development techniques and best management practices where new development has been proposed in proximity to lakes, rivers and streams within the watershed.

#### Notable awards and achievements

Currently NH has 47 watersheds listed as impaired due to elevate chloride levels resulting from salt use in winter road maintenance with the majority of those watershed

located in the southern part of the state. College Brook is one of the impaired watersheds and the impairment listing was based on data produced from this project. Starting in 2010 DES partnered with the UNH Technical Transfer Center to create the Green SnowPro Training program as a way to educate snow removal contractors on how to use salt efficiently to help reduce chloride pollution. The training course provides those who complete and pass the course with liability protection, absent gross negligence, from slip and fall lawsuits on properties they maintain. Currently there have been nearly 800 individuals who have taken the Green Snow Pro training and take the initiative to use less salt in the winter maintenance practices. This training was initiated based on the southern NH I-93 Expansion project in chloride impaired watersheds and also in response to the growing evidence for chloride contamination, especially in seacoast NH as documented by a publication from this project (Daley et al. 2009) and a study conducted by the USGS and the NH DES (Medalie 2013; http://pubs.usgs.gov/fs/2013/3011/).

#### **Number of students supported**

Three Master's students (Bianca Rodriguez, Nicholas Shonka and Marleigh Sullivan), 5 undergraduate hourly employees from the Department of Natural Resources & the Environment (Matthew Bosiak, Katie Swan, Shannen Miller, Colleen Dumphy, John Little) and 1 undergraduate hourly employee from the Engineering Department (Thomas Brigham). Two post-doctoral students were also supported by this project (Alison Appling and Adam Wymore).

#### References

- Daley, M.L. May 2002. Export of Dissolved Organic Carbon, Dissolved Organic Nitrogen and Nitrate from the Lamprey River Watershed, New Hampshire: Examining Relationships with Watershed Characteristics. Master's Thesis, University of New Hampshire, Durham, NH.
- Daley, M.L., J.D. Potter and W.H. McDowell. 2009. Salinization of urbanizing New Hampshire streams and groundwater: impacts of road salt and hydrologic variability. Journal of the North American Benthological Society 28(4):929–940.
- Medalie, L. 2013. Concentrations of chloride and sodium in groundwater in New Hampshire from 1960 through 2011. USGS Fact Sheet 2013-3011. (Available at: <a href="http://pubs.usgs.gov/fs/2013/3011/">http://pubs.usgs.gov/fs/2013/3011/</a>).
- Society for Protection of NH Forests. 2005. New Hampshire's Changing landscape. Population growth and land use changes: What they mean for the Granite State. (Available at: <a href="http://www.spnhf.org/research/papers/nhcl2005es.pdf">http://www.spnhf.org/research/papers/nhcl2005es.pdf</a>).
- Stein, S.M., McRoberts, R.E., Mahal, L.G., Carr, M.A., Alig, R.J., Comas, S.J., Theobald, D.M. and Cundiff, A. 2009. Private forests, public benefits: increased housing density and other pressures on private forest contributions. Gen. Tech.

- Rep. PNW-GTR-795. Portland, OR: U.S. Department of Agriculture, Forest Service, Pacific Northwest Research Station. 74 p.
- Sundquist D and Stevens M. 1999. New Hampshire's changing landscape. Population growth, land use conservation, and resource fragmentation in the Granite State. Society for the Protection of New Hampshire Forests, Concord, New Hampshire. 110 pp.

### Information transfer activities that utilize long-term datasets supported by NH WRRC and matching funds

- Heffernan, J.B., P.A. Soranno, M.J. Angilletta, L.B. Buckley, D.S. Gruner, T.H. Keitt, J.R. Kellner, J.S. Kominoski, A.V. Rocha, J. Xiao, T.K. Harms, S.J. Goring, L.E. Koenig, W.H. McDowell, H. Powell, A.D. Richardson, C.A. Stow, R. Vargas, K.C. Weathers. 2014. Macrosystems ecology: understanding ecological patterns and processes at continental scales. Frontiers in Ecology and the Environment 12: 5-14.
- Flint, S.F. and W.H. McDowell. 2015. Effects of headwater wetlands on dissolved nitrogen and dissolved organic carbon concentrations in a suburban New Hampshire watershed. Freshwater Science 34:456-471.
- Kaushal, S.S., W.H. McDowell, and W.M. Wollheim. 2014. Tracking evolution of urban biogeochemical cycles: past, present, and future. Biogeochemistry 121:1-21.
- Koenig, L.E., A.J. Baumann, and W.H. McDowell. 2014. Improving automated phosphorus measurements in freshwater: an analytical approach to eliminating silica interference. Limnology and Oceanography: Methods. Limnology and Oceanography: Methods. 12:223–231. DOI: 10.4319/lom.2014.12.223. March 2014.
- McDowell, W.H. 2014. NEON and STREON: opportunities and challenges for the aquatic sciences. Freshwater Science. 34:386-391.
- Meyer, A. 2014. Response of ammonium uptake to carbon availability in an agriculturally influenced first order stream. M.S. Dissertation, Department of Natural Resources & the Environment, College of Life Science and Agriculture, University of New Hampshire, Durham, NH, 50 pages.
- Shonka, N. 2014. Water quality sensors provide insight into the suspended solids dynamics of high flow storm events in the Lamprey River. M.S. Dissertation, Department of Natural Resources & the Environment, College of Life Science and Agriculture, University of New Hampshire, Durham, NH, 93 pages.

- Sullivan, M. 2014. Groundwater nitrogen attenuation in suburban and urban riparian zones. M.S. Dissertation, Department of Natural Resources & the Environment, College of Life Science and Agriculture, University of New Hampshire, Durham, NH, 94 pages.
- Appling, A. Leon, M. and McDowell, W.H. 2014. Reducing bias and quantifying uncertainty in watershed flux estimates: The R package loadflex. Submitted December 2014 to Ecosphere.

#### **Conference Proceedings & Abstracts:**

- Bucci, J. P., I. Sidor, A. Walant, M. Daley, J. Potter, W. McDowell. 2014. Detection of a Mitochondrial DNA Biomarker in Surface Water within Suburban Streams Impacted by Animal Fecal Waste: Does Flow Matter. American Society for Microbiology 2014 General Meeting. Boston, MA. May 2014.
- Daley, M.L., J.D. Potter, A. Kobylinski, C. French, S. Miller, C. Keely, J. Bucci, W.H. McDowell. 2014. Collaborative science to identify non-point nitrogen sources in a coastal New England watershed and reduce nitrogen delivery to an impaired estuary. Joint Aquatic Sciences Meeting. Portland, OR. May 2014.
- McDowell, W.H., Potter, J. D., Daley, M. L., Snyder, L., Mulukutla, G. 2014. Using sensors and sensor networks to quantify ecosystem services in developed and rural watersheds. Joint Aquatic Sciences Meeting. Portland, OR. May 2014.
- McDowell, W.H. Freshwater Science: Lessons Learned and Looking Ahead. Plenary Address, First Annual Symposium on Aquatic Science, University of Maine, Orono, Maine. January 29, 2015. (CZO, LTER, EPSCoR, and NH AES)
- Potter, J.D. Snyder, L., Mulukutla, G., McDowell, W. H. 2014. Addressing anthropogenic effects on aquatic biogeochemistry using a distributed sensor network in New Hampshire. Joint Aquatic Sciences Meeting. Portland, OR. May 2014.
- Rodriguez-Cardona, B. and McDowell, W.H. 2014. Nitrate uptake kinetics in suburban streams of New Hampshire. NH Water and Watershed Conference. Plymouth, NH. March 21, 2014.
- Rodriguez-Cardona, B., McDowell, W. H. 2014. Nitrate uptake kinetics in suburban streams of New Hampshire. Joint Aquatic Sciences Meeting. Portland, OR. May 2014.
- Shonka, N. 2014. Water quality sensors provide insight into the suspended solids dynamics during high flow events in the Lamprey River, NH. NH Water and Watershed Conference. Plymouth, NH. March 21, 2014.

- Shonka, N. and McDowell, W.H. 2014. Using In-situ water quality sensors to provide insight into the suspended solids dynamics of high flow storm events in the Lamprey River, New Hampshire. Joint Aquatic Sciences Meeting. Portland, OR. May 2014.
- Shonka, N., Potter, J., Daley, M., McDowell, W., Snyder, L. and Mulukutla, G. 2014. New Hampshire EPSCoR Intensive Aquatic Sensor Network: The Data are Flowing Fast. Climate change poster session with William Hohenstein, USDA Climate Change Program Director, and David Hollinger, Hub Leader, Northeast Regional Hub for Risk Adaptation and Mitigation to Climate Change. University of New Hampshire. Durham, NH. May 13, 2014.
- Shonka, N. 2014. Sensing Suspended Solids: Using in-situ water quality sensors to provide insight into the suspended solids dynamics of high flow storm events in the Lamprey River. Climate change poster session with William Hohenstein, USDA Climate Change Program Director, and David Hollinger, Hub Leader, Northeast Regional Hub for Risk Adaptation and Mitigation to Climate Change. University of New Hampshire. Durham, NH. May 13, 2014.
- Wymore, A. S., Mineau, M. M., Potter, J. D., Marks, J. C., McDowell, W. H. 2014. Leaf litter leachate controls bacterial communities and ecosystem processing rates. Joint Aquatic Sciences Meeting. Portland, OR. May 2014.
- Wymore, A.S. et al. 2014. Identifying the Sources of Dissolved Organic Matter in Streams Using Elemental Analysis Isotopic Ratio Mass Spectroscopy (EA-IRMS) Across a Land Use Gradient. American Geophysical Union Fall Meeting. San Fancisco, CA. December 2014.

#### **Presentations/Information Transfer**

- Appling, A. 2015. Patterns and drivers of diel solute cycles in headwater streams. Annual Lamprey River Science Symposium. University of New Hampshire, Durham, NH. January 9, 2015.
- Daley, M.L. 2014. Led field trip for undergraduate and graduate students to sites in the Lamprey River Hydrologic Observatory. September 16, 2014.
- Daley, M.L. 2014. Water Quality Research in the Lamprey River Hydrologic Observatory. Presentation to University of New Hampshire undergraduate class: Studio Soils. October 25, 2014.
- Daley, M.L. 2014. Great Bay watershed management. Presentation to University of New Hampshire class: Watershed Water Quality Management. December 2, 2014.

- Daley, M.L. 2015. Non-point nitrogen sources and transport in the Great Bay watershed. Annual Lamprey River Science Symposium. University of New Hampshire, Durham, NH. January 9, 2015.
- Daley, M.L. 2015. Forests, Farms, and People: How different sources contribute nitrogen to Great Bay. 2015 NH Farm & Forest Exposition. February 9, 2015. Manchester, NH.
- Koenig, Lauren. 2014. Served as an instructor for the STEM mini-course offered August 25-29th through the CONNECT program at UNH (http://www.unh.edu/connect/). The objective of the course is to help incoming freshmen that come from groups with historically low retention in STEM majors (e.g. low-income, multicultural, first-generation college students) build skills that are needed to succeed in their academic programs (e.g., writing of lab/research reports, basic math and statistics for analyzing scientific data). There were 12 students in the class, but the broader CONNECT program serves approximately 100 students.
  - Students measured soluble reactive phosphorus (SRP) concentrations across sites with different land uses for their project (WHB, LMP73, Burley Demeritt, College Brook and Pettee Brook). They had to give a general presentation to the entire CONNECT program (including non-STEM majors), so to best communicate their study, they chose to combine a traditional science powerpoint presentation with a music video. Their version of "These boots were made for sampling" <a href="http://www.youtube.com/watch?v=lQCZ4XEwj7c&feature=share">http://www.youtube.com/watch?v=lQCZ4XEwj7c&feature=share</a>.
- McDowell, William H. September 12, 2014. Interviewed live by John Dankosky from Connecticut Public Radio along with Dr. Kaushal on "Understanding the Urban Ecosystem". <a href="http://sciencefriday.com/segment/09/12/2014/understanding-the-urban-ecosystem.html">http://sciencefriday.com/segment/09/12/2014/understanding-the-urban-ecosystem.html</a>.
- McDowell, W.H. 2015. Do sensors matter? Improved precision in flux estimates with continuous data. Annual Lamprey River Science Symposium. University of New Hampshire, Durham, NH. January 9, 2015.
- Snyder, L. 2015. Enhanced protocols for managing a network of modern water quality sensors. Poster. Annual Lamprey River Science Symposium. University of New Hampshire, Durham, NH. January 9, 2015.
- Wymore, A. 2015. Identifying sources of dissolved organic matter (DOM) in streams using EA-IRMS and Py-GC/MS across a land-use gradient. Annual Lamprey River Science Symposium. University of New Hampshire, Durham, NH. January 9, 2015.

#### **Press Releases**

- Humphries, C. 2014. The city is an ecosystem, pipes and all. What scientists are finding when they treat the urban landscape as an evolving environment of its own. McDowell, W.H. interviewed for article on October 6, 2014. Published in The Boston Globe on November 7, 2014.

  <a href="http://www.bostonglobe.com/ideas/2014/11/07/the-city-ecosystem-pipes-and-all/HjLVemBs9nPiuE53PjPSLK/story.html">http://www.bostonglobe.com/ideas/2014/11/07/the-city-ecosystem-pipes-and-all/HjLVemBs9nPiuE53PjPSLK/story.html</a>.
- McDowell September 10, 2014. UNH Scientists Find Urban Ecosystems "Evolve," Require Sustainable Management. University of New Hampshire press release. September 10, 2014. <a href="http://www.unh.edu/news/releases/2014/09/ds10evolve.cfm#ixzz3D10ttLHP">http://www.unh.edu/news/releases/2014/09/ds10evolve.cfm#ixzz3D10ttLHP</a>.
- McDowell, W.H. 2014. A river runs through it: U.S. cities' waterways show consistent patterns of evolution. NSF press release. September 10, 2014. http://www.nsf.gov/discoveries/disc\_summ.jsp?cntn\_id=132583&org=NSF
- McDowell, William H. September 23, 2014. Interviewed for the "University of Maryland professor tailors watershed test to urban areas like College Park" press release. The Diamondback. The University of Maryland's Independent Student Newspaper. <a href="http://www.diamondbackonline.com/news/article\_5128a2e2-42b5-11e4-b909-001a4bcf6878.html">http://www.diamondbackonline.com/news/article\_5128a2e2-42b5-11e4-b909-001a4bcf6878.html</a>.

## Green Mountain Conservation Group meetings, workshops and presentations supported by matching funds

#### 2014

- March 20<sup>th</sup> 6:30-8 pm. Putting water where it belongs—septic systems and catch basins. with Russ Lanoie Ossipee Library
- April 6th 4-8 pm 16th GMCG ANNUAL MEETING -Harry Vogel Guest speaker about the health of loons
- April 18<sup>th</sup> 9-11am RIVERS Water Quality Monitoring Volunteer Training at GMCG May 8<sup>th</sup> 7pm The State of Bobcats in New Hampshire UNH professor of Wildlife Biology, John Litvaitis Thurs. Ossipee Library
- June 14<sup>th</sup>1-6pm Bikers for Clean Water Green Mountain Conservation Group celebrates "Aquifer Appreciation Day" on Saturday at the Yankee Smokehouse.
- July 12<sup>th</sup> 9-12 Watershed Management Plan & 10 year WQM report-- Totem Pole, Freedom
- August 2nd Hazardous Waste Day at the Ossipee Town Garage
- August 20th 9-12:30 Macroinvertebrate Workshop -GMCG and NH Fish and Game
- August 27th 4:00 Rain Barrel workshop with GALA at Huntress House
- August 28<sup>th</sup> Well Water Testing. Promote a healthy aquifer- collect and deliver well water samples to NHDES for testing
- August 23<sup>rd</sup> 5pm 2014 Fund Raiser, w/Denver Holt presenting from the Owl Research Institute Sat. Wolfeboro

- September  $15^{\text{th}}-24^{\text{th}}$  Volunteer Biological Assessment Program (VBAP) stream studies with 4 watershed schools
- October 28<sup>th</sup> Well Water Testing. Promote a healthy aquifer- collect and deliver well water samples to NHDES for testing
- November 6<sup>th</sup> 6-8 pm Natural Resource Based Planning workshop with Steve Whitman. Runnells Hall Open to the public and municipal officials especially encouraged to attend
- December 4<sup>th</sup> 6-8 pm Youth Water Quality Community Presentation with 4 schools at Ossipee Town Hall

#### 2015

February 21<sup>st</sup> What Lives in your backyard? with Naturalist Barbara Bald February 26<sup>th</sup> 6-7:30 How Climate Change is Impacting Water Quality of Ossipee Lake - with Dr. Lisa Doner and Plymouth State University graduate student Melanie Perello